





Authority of the government emanates from the people.

3rd Asia Smart City Conference Yokohama, Japan





Ginerillan

Samboan

Oslob





CEBU

Ideal Hub and Gateway to the Global Market



PEOPLE

PLANET

PROSPERITY





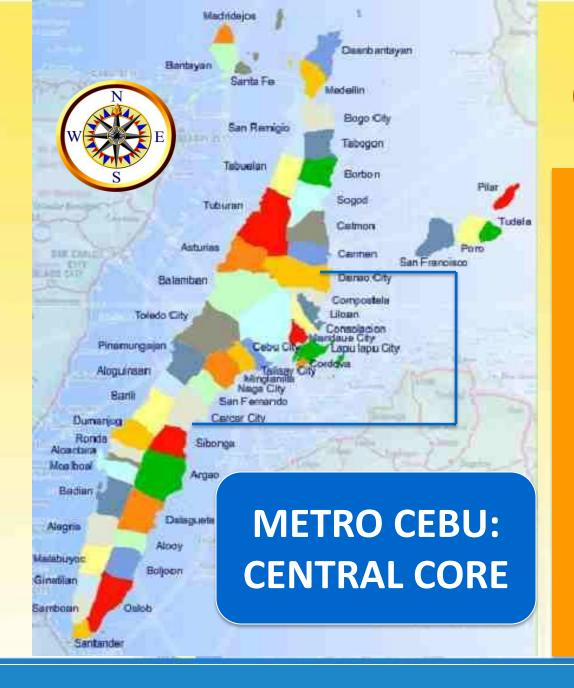


CEBU

- ❖ Founded in August 6, 1569
- ❖ Island in Central Visayas
- ❖ 7 Cities & 44 Municipalities
- Capital: City of Cebu
- ❖ 365 miles **south of Manila**
- ❖ Population: 2.6 Million (2010)

QUALITY OF LIFE FOR ALL





CEBU





Opportunity to learn, acquire skills, & make a living



Environment for business & community

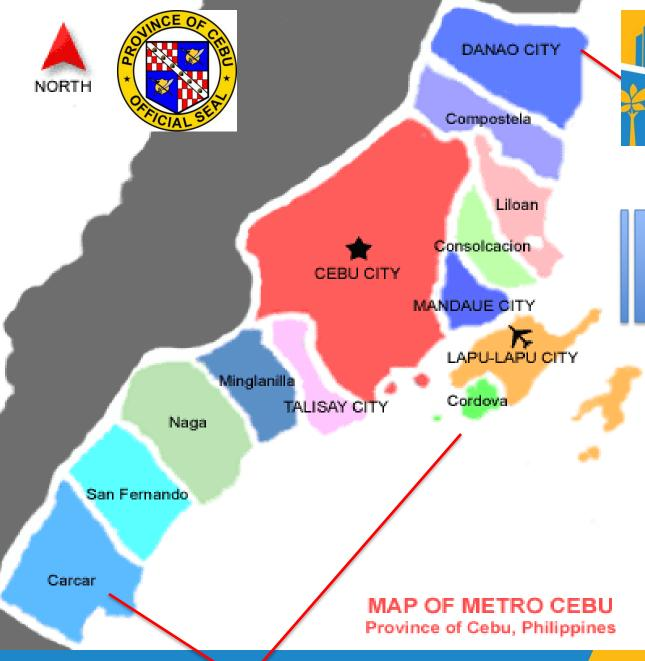


Quality of life in live, work, and play spaces



Cooperation of all in realizing the vision







20% of Total Area67 % of Population

13 cities and
municipalities
in 1 province
covering Metro Cebu as
subscribed to by the
Metro Cebu
Development and
Coordinating Board
(MCDCB)



6 Cs of Smart Cities



CONNECTED

COMPACT

COMPLETE

CONVIVIAL

COMPLEX

CONSERVING

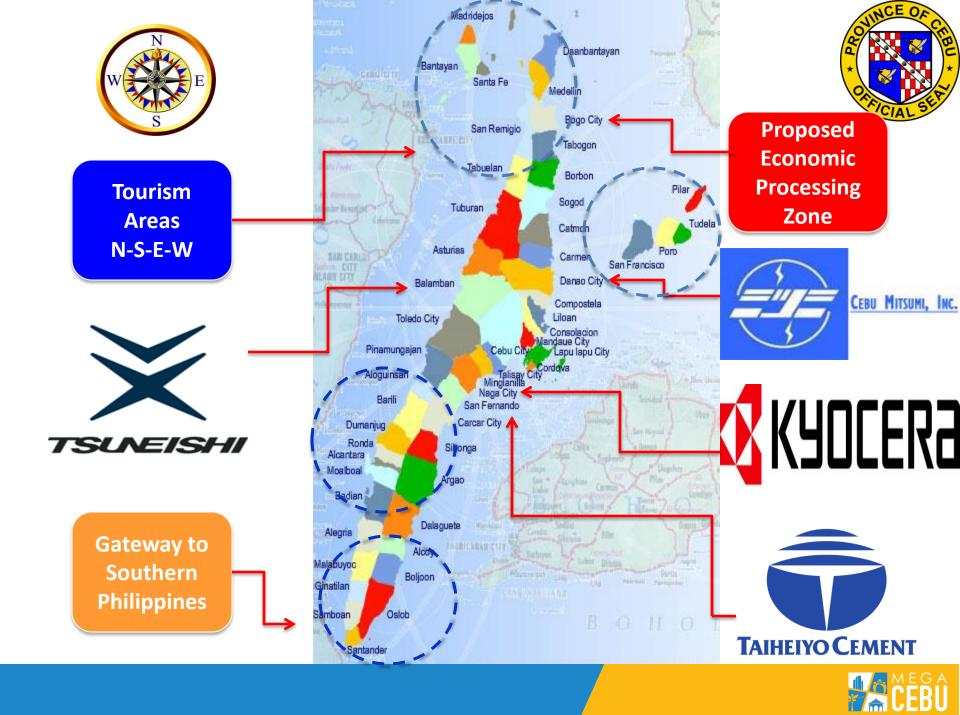


Smart Cities: compact, pedestrianfriendly, mixed-use communities



TRANSPORT







Roadmap Study for Sustainable Urban Development of Metro Cebu 7 SUB-ROADMAPS



4 STRATEGIES

Mobility

Metropolitan Competitiveness Enhancement Competitiveness



- **Urban Transport and Highway Network**
- **Water Supply and Disposal Management**
- **Solid Waste** Management
- **Smart SRP Development**

Metropolitan Administration



An Overall Roadmap integrating 7

sub-roadmaps





Livability

Population Distribution and Urban Cluster System in Metro Cebu 2050 **NORTH** The Roadmap Study for Sustainable Urban Development in Metro Cebu Danao 288 Compostela **WEST** 103 Liloan 297 Consolacion 341 Cebu 1,228 Cordoba 124 Talisay 406 **SOUTH** Minglanilla <Notes:> San Fernando 168 **Population** Figures attached to LGU's name stand for projected 1,000,000 500,000 population in 2050. 1:70,000 Source: Prepared by JICA Project Team Source (Satellite Imagery): CNES 2014, Distribution Astrium Services / Spot Image S.A., France, all rights reserved Source (Administrative Boundary): NSO, 2013 ČEBŮ Vaves Legend Administrative Boundary Pasture Area Sand Area Water/Sea/River Urbanized Area Vacant Area Agricultural Area Quarry and Others Mangrove Area Forest Area Roads Mursh Area







Santander

CEBU



+

Health & Social Services



Countryside Development



Education & Technical Vocational Training



Infrastructure Development & Private Sector Cooperation



Environment Protection, Climate Change, DRRM

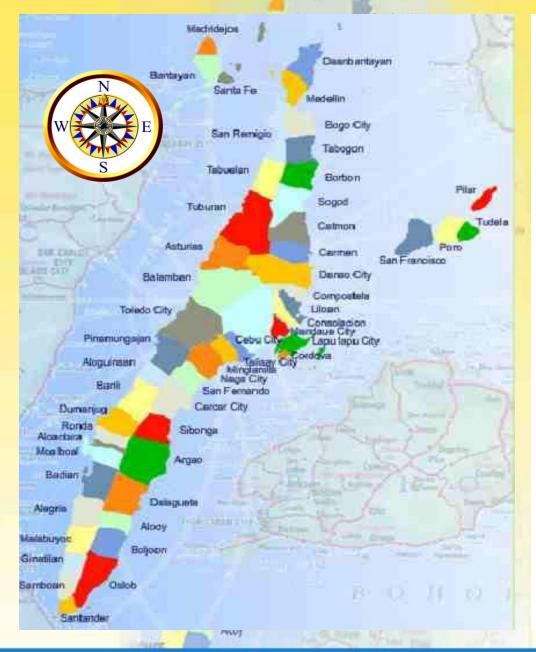


Law and Order















Our Future Cebu

We envision Cebu as an ideal hub and gateway to the global market with people sharing the benefits of a vibrant economy, nurturing ecology and living in a peaceful and empowered community governed by transparent, accountable, competent and responsive public servants.





Domo arigato gozaimasu



