



# **Sia Smart City Conference**

29-30 October, 2014 Yokohama



Md. Ibraheem Hosein Khan
Administrator
Dhaka South City Corporation
Bangladesh

## **Basic Information of DSCC**

| Sl. | Iteam                   | Quantity     | Sl. |                   | Quantity        |
|-----|-------------------------|--------------|-----|-------------------|-----------------|
| 1.  | Area                    | 45.00 sq.km. | 16. | Market            | 70 nos.         |
| 2.  | Population              | 2.9167 mil.  | 17. | School for song   | 12 nos.         |
| 3.  | Zone                    | 5 nos        | 18. | Underpass         | 1 nos           |
| 4.  | Ward                    | 57 nos       | 19. | Road              | 781.83 km       |
| 5.  | Flyover                 | 3 nos        | 20. | Footpath          | 217.38 km       |
| 6.  | Footover Bridge         | 40 nos.      | 21. | Drain (Open+Pipe) | 466.43+495.43km |
| 7.  | Educational institution | 2 nos        | 22. | Traffic Signal    | 40 nos          |
| 8.  | Hospital                | 2 nos        | 23. | Sodium Light      | 7,996 nos       |
| 9.  | Maternity Center        | 1 nos        | 24. | Tube Light        | 22,492 nos      |
| 10. | Community Center        | 35 nos.      | 25. | LED Solar light   | 122 nos         |
| 11. | Parks                   | 28 nos       | 26. | Sanitary Landfill | 1 nos           |
| 12. | Play Ground             | 10           | 27. | Vehicle           | 405 nos.        |
| 13. | Graveyards              | 3 nos        |     |                   |                 |
| 14. | Cemeteries              | 2 nos        |     |                   |                 |
| 15. | Gymnasium               | 21 nos       |     |                   |                 |

## Development of Transport

## Strategic Transport Plan (STP) 2004-24

- 1. Efficiency, 2. Mobility & Accessibility, 3. Safety,
- 4. Affordability, 5. Achievability, 6. Economic Development,
- 7. Social Development, 8. Environment

| <u>Output</u> | -<br><u>-</u> |
|---------------|---------------|
|               |               |

- 50 Road project=
- 3BRT& 3MRT lines=
- Busses regular service=
- Traffic Management=
- Pedestrian Facilities=
- NMT Transportation=
- Circular Waterways=
- Development of Railway=

## **Inputs**

USD 967 million

USD 3.1billion

USD 50 million

USD 20 million

USD 10 million

USD 10 million

USD 50 million

USD 1.0 billion

Total = USD 5.2 billion



## Activities addressing Climate Change

Climate Change

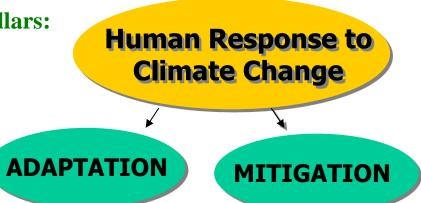
The Climate Change Action Plan is built on six pillars:

- 1. Food security, social protection and health
- 2. Comprehensive disaster management
- 3. Infrastructure to ensure that existing assets
- 4. Research and knowledge management
- 5. Mitigation and low carbon development
- 6. Capacity building and institutional strengthening
  - **☐** Well coordinated effort in Carbon Discloser Project (CDP) with C40
  - □ DSCC is working with JICA to build up a low carbon society
  - ☐ Dhaka is the lead city of the climate change cluster of CITYNET
  - □Carbon savings initiative taken by Dhaka South City Corporation:

Dhaka South City Corporation (DSCC) is working in line with the national strategy of climate change. DSCC has taken up some programs for the reduction of green house gases.

☐ Clean Air and Sustainable Environment (CASE) Project:

To improve air quality and safe mobility in Dhaka through the implementation of demonstration subprojects in urban transport and brick making.







#### सूबिकमा शूर्वरछी क्वबीय ह

আতংক নয়...

- 🥽 पाहि निर्वेशन यक पात क्यों ।
- चाप विक विकित्ना न तक्षा वानि वात ज्ञाना ।
- 🗫 বাইঃনিগম খানে কোন জিনালগঠ না বাবা।
- 😂 আসৱাকার দেরাখের সাতে ক্র দিয়ে অটকালো।
- 🌫 বাংগাদেশ ভাতীয় বিশ্বিং বোড অনুসক্তা বতে ভকা/স্কাৰনা নিৰ্মণ কৰা।
- 늘 কুল ধর্মতে ভূমিকভোর সচেতাতামূলক শিক্ষা ও মিডিয়ার মাধ্যমে গুলেজা।

#### बाधि विर्वाभक राष्ट्र राजशत विश्वभारणी



ভূমিকম্প বেকে নিরাপদ থাকতর করনীয় ।

नतम भन्ना, खानातन गानमा बन्ध खनकान कहा (Drop, Cover & Hold)

- জনা লার বা ছংগ্রেক দ্রুত সরে বাওয়া ওবং টেবিক-বেগ্র-তেত্ত্বের নীলে বা বা শে আপ্রর নেয় ।
- শহরেরীতে বাকলে বুকলেদক থেকে দুরে বাকা।
- ক্ষকরী ভিত্তিতে বিদ্যুৎ সরবর্ত্তার বন্ধ করা এক চুলা নিভিয়ে দেয়া।
- মুঁটু পেছে বলে মাৰা নিচু কৰা, এক হাত মুডিছে মাছে ৰাগা এক মদ্য মাতে শক্ষ বিছু খৰে ৰাখা।
- কম্পন বন্ধ আল উঠে দল্পিলো এবং নিলেশিত লম বেশন্থলের দিকে মাওয়।
- পূর্ব বিথারিত বহিগমিন পথ ধরে সাওয়া।
- আগতের মারা অনুসারী ক্রেটী বিরাজন করে প্রথমিক চিকিলা ব্যবস্থা কর।



ভূষিকদেশর পর্বাভাস দেয়া যায় না ও প্রতিরোধ করা যায় না

#### ভূমিকলা পরবর্তী করনীয় ।

- **≫ আহতদের উত্থার ও চিকিৎসার ব্যবস্থা কর**।
- 🤝 महासर होया तथा माजन करता।
- 🧫 वं बंद अ ब्रोनि महत्वेर गर्ज ।
- ॐ प्रस्नुती वर्ष व्य (प्रजी कर्य । विভिন्न अध्यात मास्त्र मध्य कता ।
- কভালত কৰেল প্ৰবিশ্ব কৰে।
- च्या-स्थेगासंग नेतुस्थेन गर्व ।
- 🌫 ধন্দোশ্ব ভবালমূহের দীরাবার্ত্ত বেটনী তৈরী বার
- च्यो मेर्चन ए उस्त व्यंत्रा तम नसम् करा ।
- 🦐 मृत्यन वस्त्रज्ञना यस्यविकद्वारा शक्त नामकत् ।
- 🌫 मंग्रीव ब्रांन, निगमिक (क्वानेश मर्गर्व, वन हिस्काने ৰুনে, বিশ্ছিত সময়ক কোড বুনু লাবীকা বলা।



তুৰিকক্ষে অনিরাপদ কাঠাৰোই থানহানির জন্য দারী



#### THE PROPERTY.

ঢাকা ভূমিণ মিটি কপ্রনির্বানন কটোল রাম-৯৫৫৬০১৪

548 ACCOUNTY P. COUNTY S. A. A.

চাকা ভোট্টেপরিটিন পুরিশঃ MB-0008\$46, 466

> प्रतिक देशों परीक्ष प्रमुख्यान करने देशी करने र्वेल्ड्र क्या स्टॉनिक सर पान BNEC प्रमुख्य क्टल सहस्राहत विसेश जनम् विकासिक्टील बाह्य - प्रमाण विक्टील बाजार विज

ঢাকা দক্ষিণ সিটি কর্পোরেশন

## **Urban Planning**

## **Planning issues: Mapping**


Identify key challenges regarding urban development/planning

- 1. Unplanned growth
- 2. Dense Population
- 3. Lack of Infrastructure
- 4. Inadequate Roads/Footpaths
- 5. Green area/open spaces.



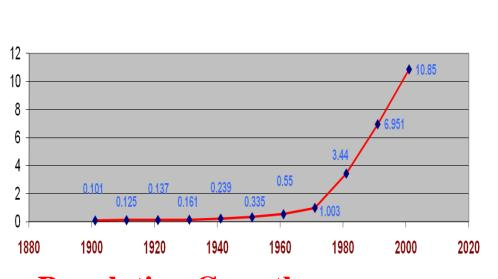
### Identify key opportunities to address those challenges

- 1. Community strength
- 2. Volunteer Group, NGO, Building Code,
- 3. Workshop/training/education facilities,
- 4. GIS Database of all buildings,
- 5. Natural Water Resources,

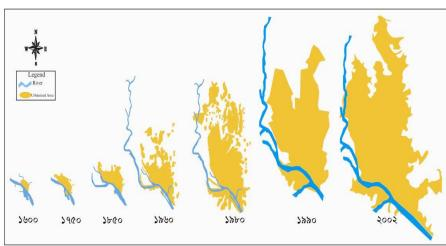


## What could be the possible solutions to solve those challenges

- 1. Short-mid-long term plan:
- 2. Achievement of Millennium Development Goals (MDGs)
- 3. Implementation of Detailed Area Plan (DAP) and Strategic Transport Plan (STP) for Dhaka.
- 4. Develop pedestrian facilities.
- 5. Implementation of Neighbourhood planning.
- **6. Satellite Town Development.**







#### **Population Growth**

Physical Growth

## Conclusion

While urban growth continues at a rapid rate, environmental conditions deteriorate and access to land and shelter by the low income urban majority of the city's population becomes more and more difficult; existing policies, techniques and institutional arrangements for managing Dhaka's growth are inadequate in most respects, that is, ineffective mechanisms for land use planning, land regulation and transfer, inappropriate and non-enforced land use, building and infrastructure regulations, under-used high value Government holdings, absence of cost recovery mechanisms and lack of institutional procedures.

Dhaka one of the fastest growing Metropolis in south Asian region. For sustainable development of the city, Urban Planning and its implementation is very much essential at this moment. In macro level – implementation of greater Dhaka about 1550 sq. km. and implementation of Strategic Transport Plan. In Micro level – parks, playgrounds, graveyards, intersections, road islands etc.



# Thank Would

